

Meteostar's Leading Environmental Analysis and Display System (LEADS®) satellite solutions provide a complete set of professional

Meteostar's Leading Environmental Analysis and Display System (LEADS®) satellite solutions provide a complete set of professional meteorological reception and data integration tools to meet all of you weather decision-making needs.


MeteoStar Provides Direct Readout Systems for...

- GOES-GVAR
- Meteosat Series
- GMS (MTSAT)
- FY2 Series
- NOAA POES

- MODIS Aqua
- MODIS Terra
- Oceansat
- DMSP


- NOAAPort
- METOP
- EUMETSAT
- WAFS/SADIS

Future Satellite Support











MeteoStar

99 Inverness Drive East, Ste. 130 Englewood, CO 80112, USA (303) 242-5002

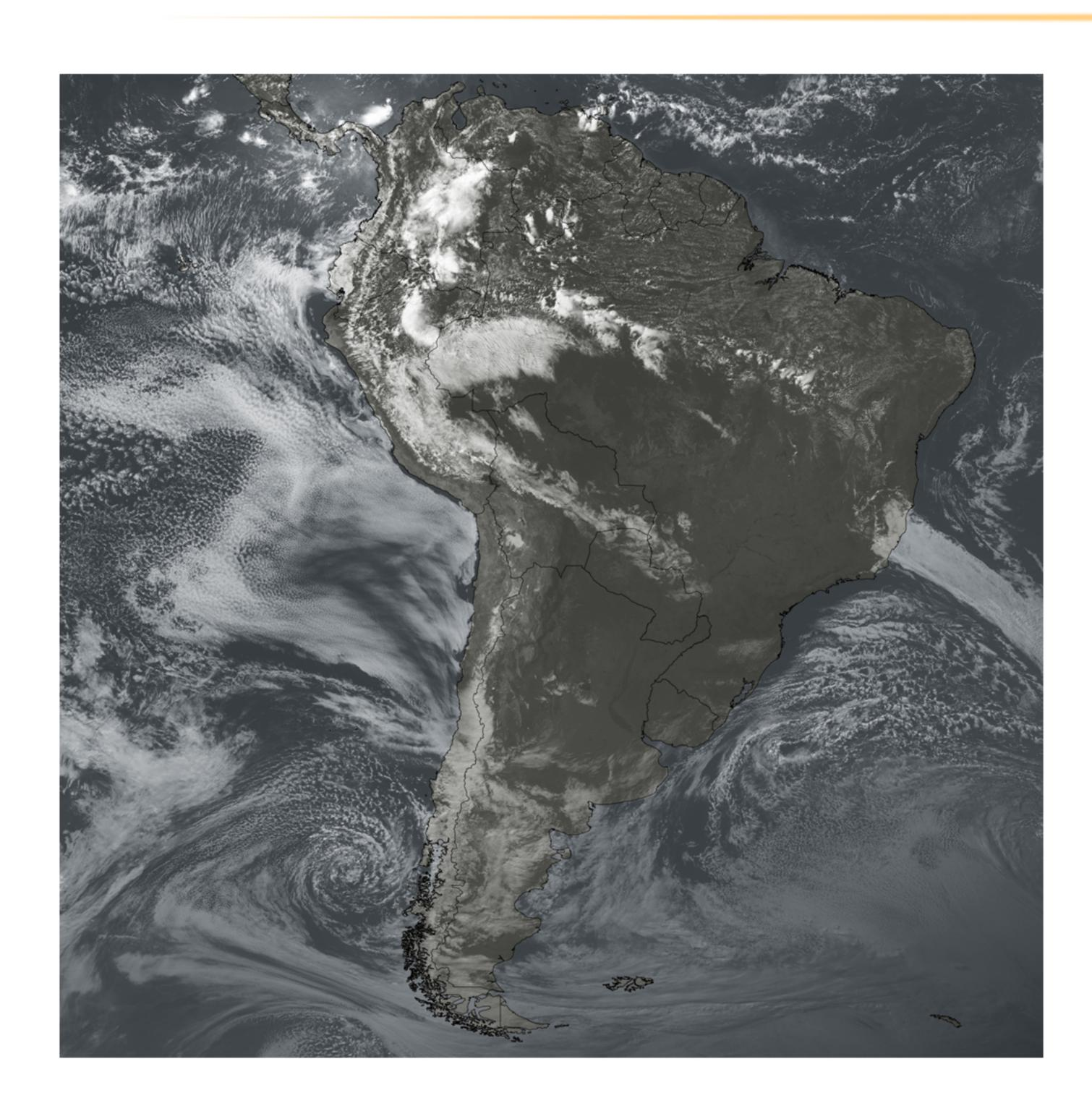
sales@meteostar.com www.meteostar.com Sutron 22400 Davis Drive Sterling, VA 20164

(703) 406-2800


sales@sutron.com www.sutron.com

Satellite Systems

LEADS® Magellan - Direct Receive Satellite Solutions




MeteoStar's Magellan systems are the perfect solution for simple, easy-to-use, high resolution satellite reception from the numerous international satellite agencies and their constellations of geo-stationary and low-earth orbiting satellites.



LEADS® Plus - Integrated Weather Data Reception Systems

MeteoStar provides total package systems combining global weather data feeds into the most advanced weather toolkit on the market today! The ease of product creation and distribution that comes from LEADS® Plus systems ensures that forecasters and decision makers receive the most accurate and timely integrated weather information possible.





(703) 406-2800