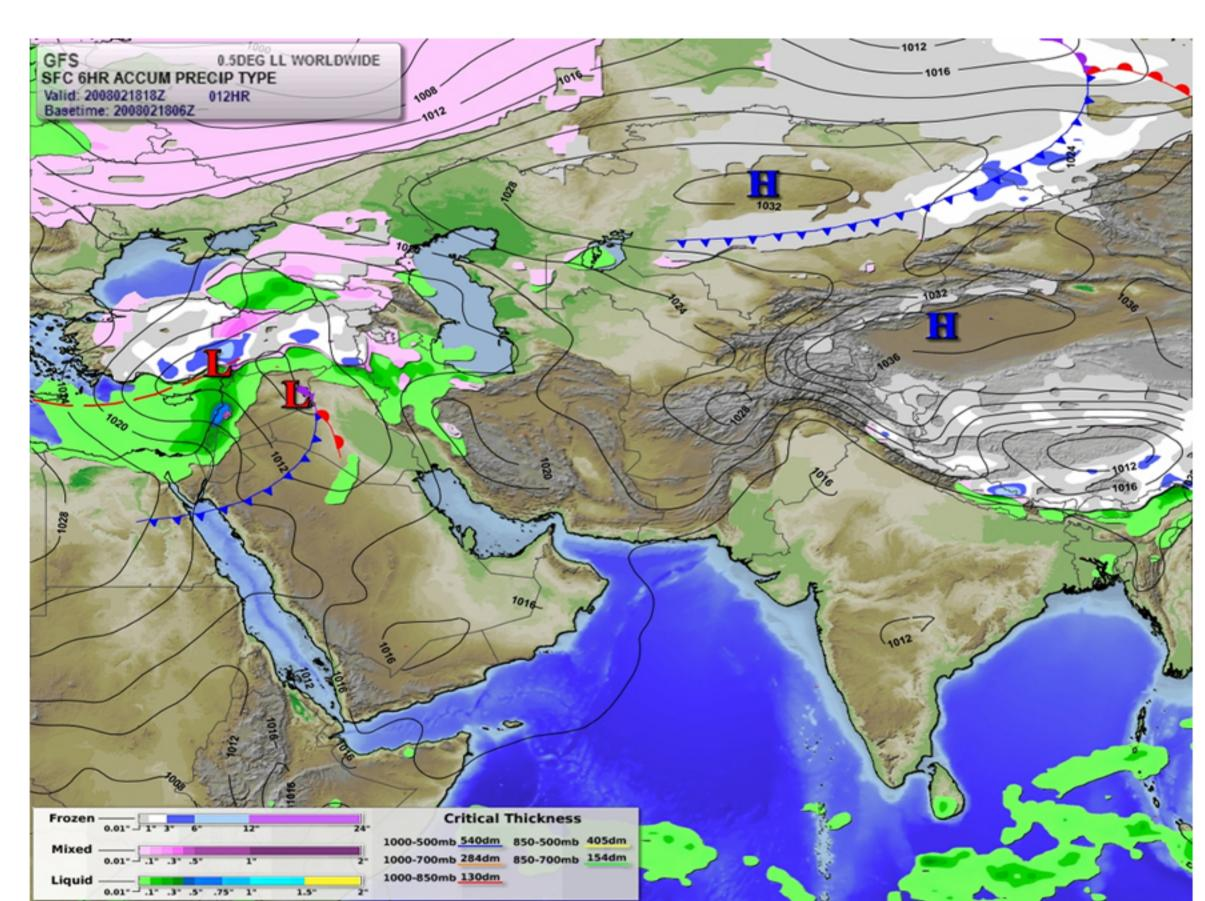


# LEADS®: The complete toolkit for the professional meteorologist

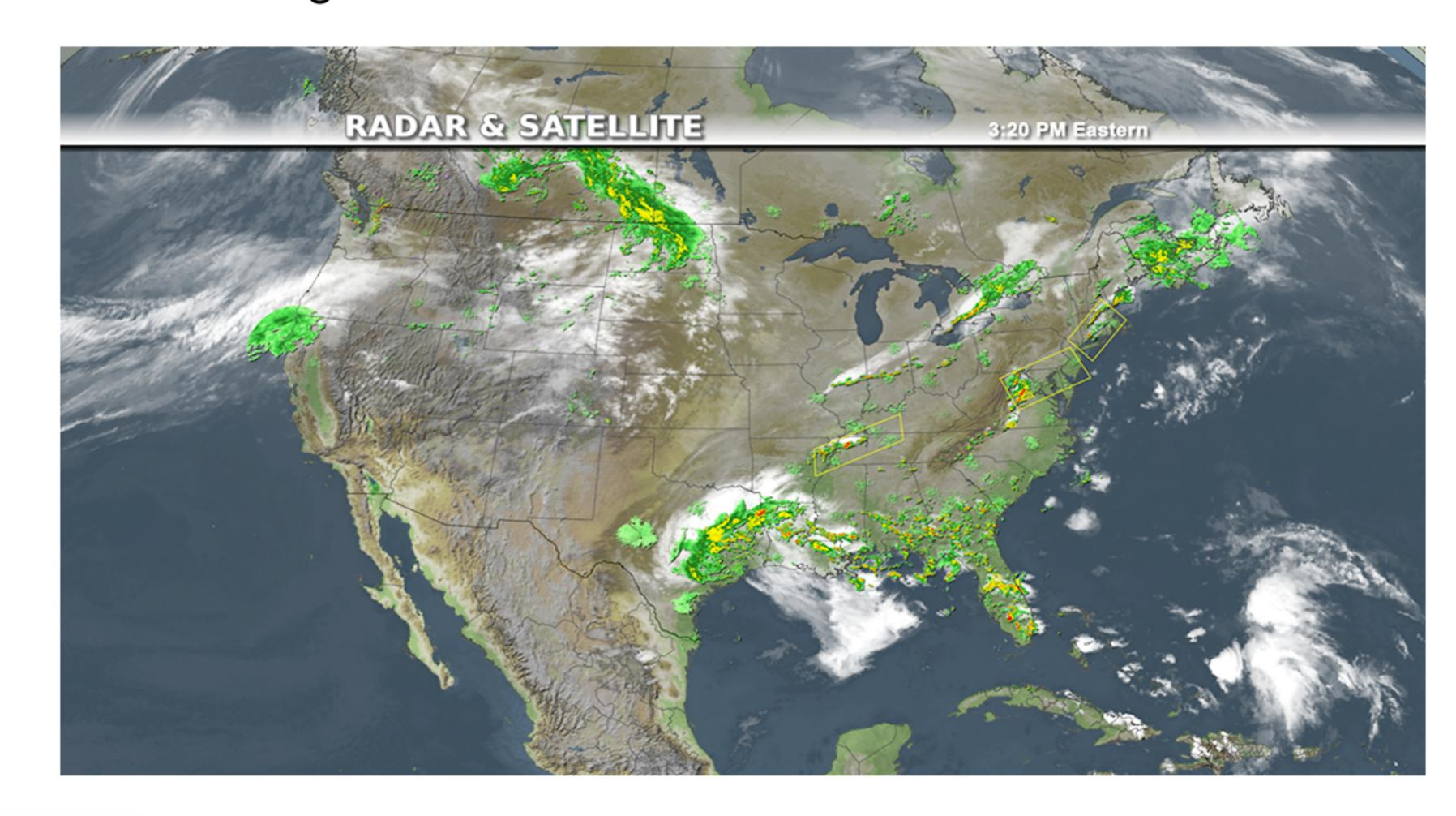
MeteoStar presents the Leading Environmental Analysis and Display System (LEADS<sup>®</sup>). The LEADS<sup>®</sup> product line provides data synthesis, visualization, and product distribution solutions to ensure that you can maintain the highest level of situational awareness.

# Integrated Professional Weather Capabilities

- General Forecasting
- Nowcasting
- Product Optimization
- Road Condition Monitoring
- Energy Markets and Commodities
- Data Distribution



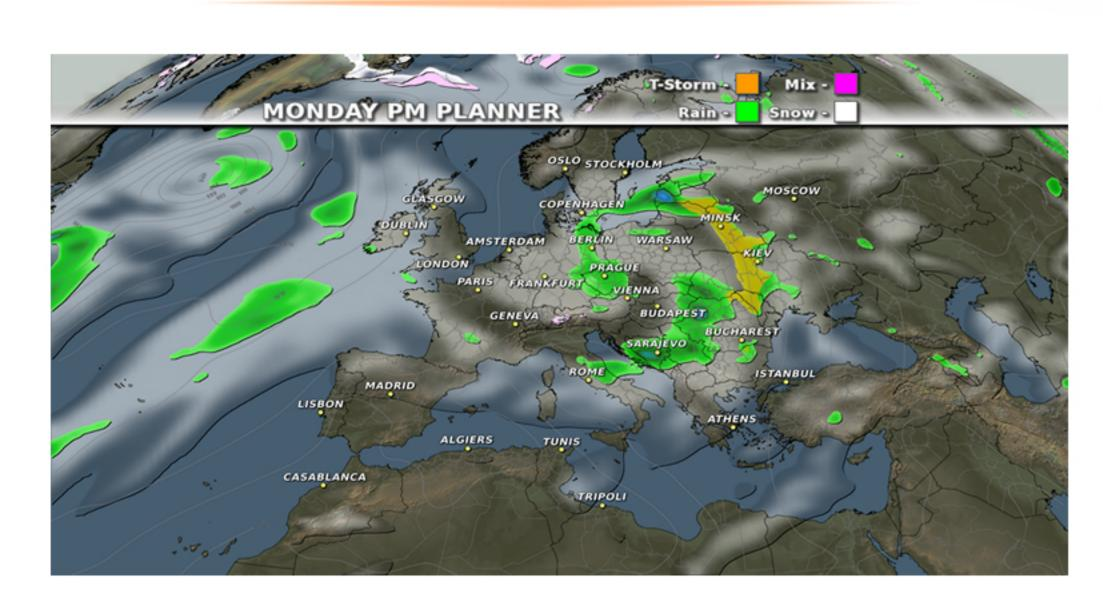
- First-Guess WMO Bulletin Generation
- Global Weather Data Integration
- Media
- Research
- Emergency and Disaster Response
- Alerting Modules





# Meteorological Solutions


### General




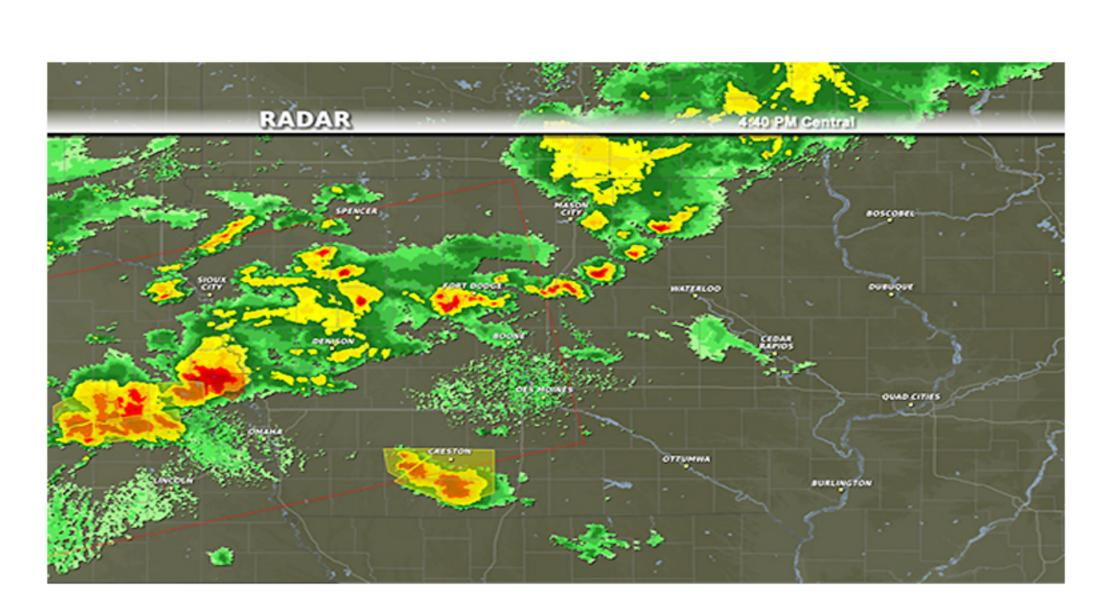
- Alerting
- Bulletin Generation
- Calculators & Functions
- Custom Maps
- Drawing Tools
- METWATCH
- User Preferences



# Tropical

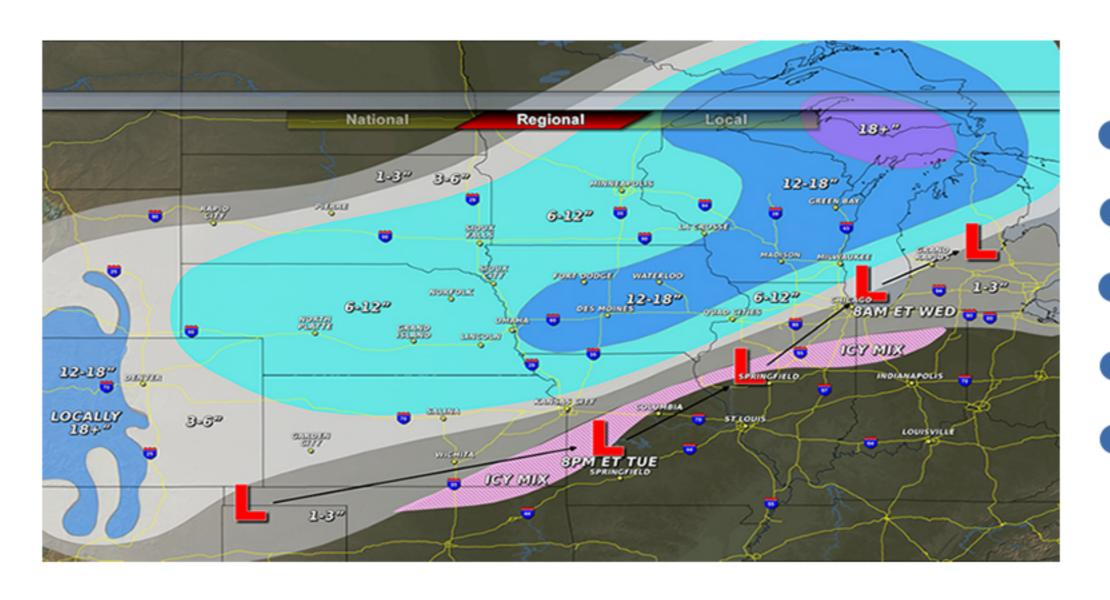








- Bulletins
- Danger Areas
- Dvorak analysis
- Multiple issuing agencies
- Track Plots
- Watches & Warnings



#### Satellite

- Geostationary Satellites
- Polar Orbiting Satellies
- Multiple Channels
- Mosaics & Blending
- Histograms
- Derived Products

### Severe

- High Resolution Radar
- NWP
- Soundings & XSections
- Wind Profilers
- Surface & Upper Air Analysis
- Watches & Warnings

#### Winter

- Derived Snow/Ice Totals
- High Resolution NWP
- METAR/TAF
- Radar Precipitation Type
- WWA

